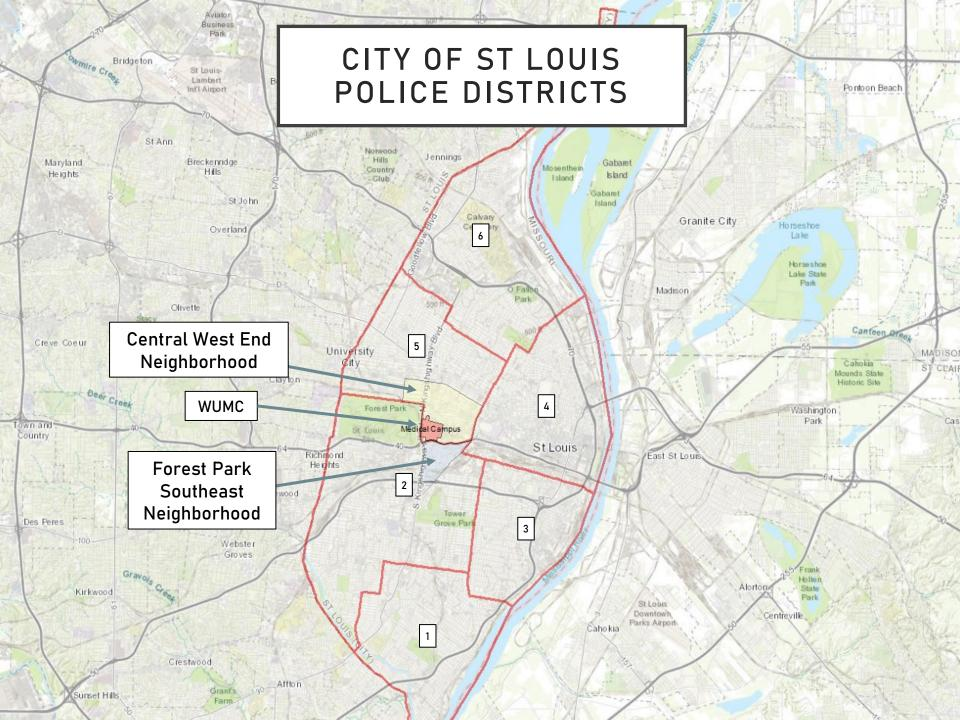
# March 2025 Monthly Crime Report

## FOREST PARK SOUTHEAST CENTRAL WEST END

Washington University Medical Center



#### DISTRICT 5 SUMMARY NOTES

There are 15 neighborhoods in District 5.

- Academy
- Central West End
- DeBaliviere Place
- Fountain Park
- Hamilton Heights
- Kingsway East
- Kingsway West
- Lewis Place
- Skinker-DeBaliviere
- The Greater Ville
- The Ville
- Vandeventer
- Visitation Park
- Wells-Goodfellow
- West End

- The lowest number of crimes in one neighborhood was <u>5</u> in Visitation Park
- The highest number of crimes in one neighborhood was 124 in the Central West End
- The average number of crimes per neighborhood was 38.67
- The lowest crime rate per 100,000 in one neighborhood was 384.71 in Skinker-Debaliviere
- The highest crime rate per 100,000 in one neighborhood was 2238.21 in Kingsway East
- The overall crime rate in District 5 was 1025.5

#### DISTRICT 2 SUMMARY NOTES

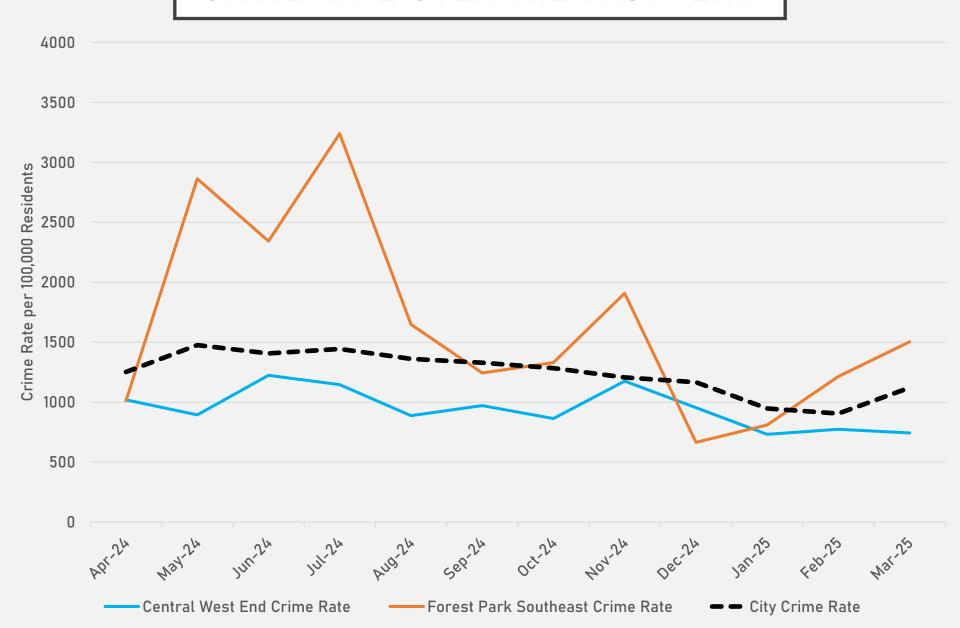
#### There are 19 neighborhoods in District 2.

- Botanical Heights
- Cheltenham
- Clayton-Tamm
- Clifton Heights
- Ellendale
- Forest Park Southeast
- Franz Park
- Hi-Pointe
- Kings Oak
- Lindenwood Park
- Northampton
- Shaw
- Southampton
- Southwest Garden
- St. Louis Hills
- The Hill
- Tiffany
- Tower Grove South
- Wydown-Skinker

- The lowest number of crimes in one neighborhood was 1 in Wydown-Skinker
- The highest number of crimes in one neighborhood was <u>95</u> in Tower Grove South
- The average number of crimes per neighborhood was <u>22.16</u>
- The lowest crime rate per 100,000 in one neighborhood was 89.21 in Wydown-Skinker
- The highest crime rate per 100,000 in one neighborhood was 3592.81 in Kings Oak
- The overall crime rate in District 2 was 543.18

<sup>\*</sup>Southampton is split between District 2 and District 1.

### NEIGHBORHOODS VS CITY CRIME RATE OVER THE PAST YEAR



# FOREST PARK SOUTHEAST NEIGHBORHOOD DETAIL

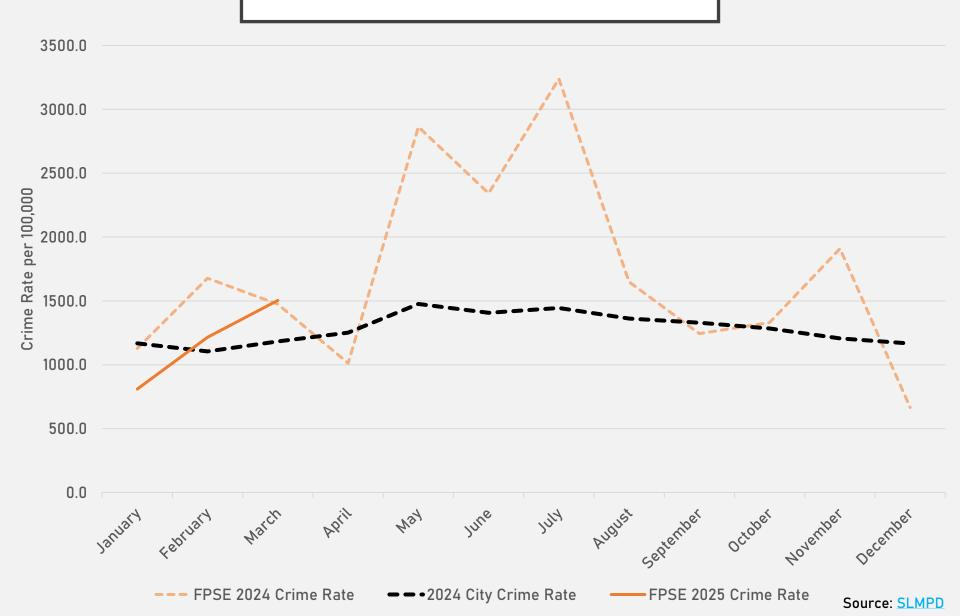
#### FOREST PARK SOUTHEAST SUMMARY NOTES

- 52 total crimes in March 2025
  - Up 2% compared to March 2024 (51 crimes)
  - 9 crimes against persons in March 2025
    - Down 25% compared to March 2024 (12 crimes)
- 124 total crimes so far in 2025
  - Down 20% compared to this time in 2024 (155 crimes)
  - 14 total crimes against persons so far in 2025
    - Down 42% when compared to this time in 2024 (24 crimes)

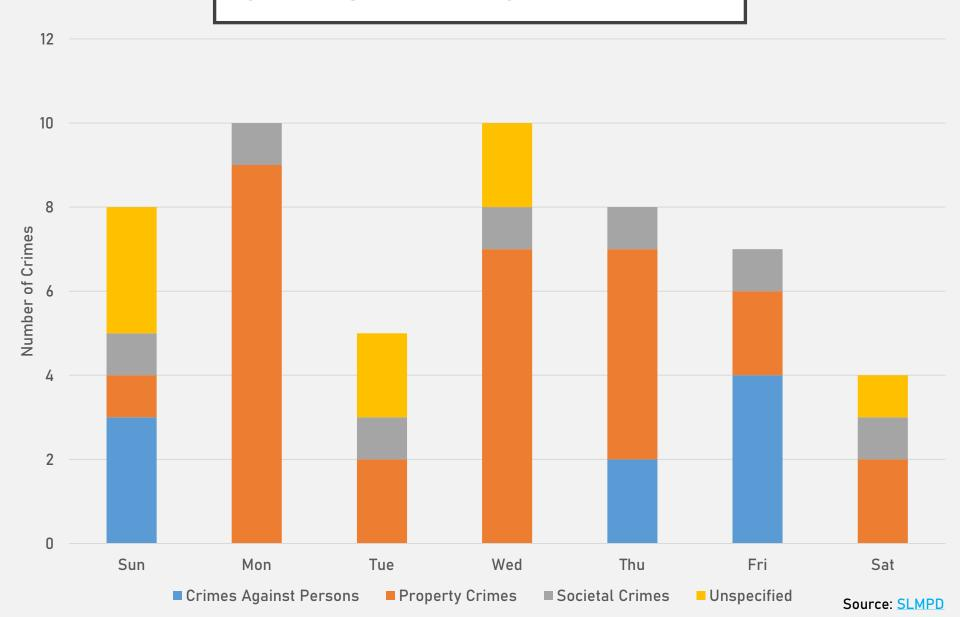
### FOREST PARK SOUTHEAST YEAR TO YEAR COMPARISON

Jan	Feb	Mar	Apr	May	Jun	Jul	Aug	Sep	Oct	Nov	Dec	Total
4	3	3	1	3	0	2	3	1	0	6	2	28
0	0	0	0	0	0	0	0	0	0	0	0	0
1	1	1	1	2	6	3	1	0	4	3	0	23
0	0	2	0	0	0	0	0	0	0	0	0	2
10	16	12	10	29	26	36	17	10	14	16	4	200
4	2	6	4	6	5	8	5	5	2	1	3	51
1	0	0	0	1	0	0	2	0	1	1	1	7
20	22	24	16	41	37	49	28	16	21	27	10	311
Jan	Feb	Mar	Apr	May	Jun	Jul	Aug	Sep	Oct	Nov	Dec	Total
0	0	4										4
0	0	0										0
0	1	0										1
0	0	0										0
3	14	13										30
5	9	3										17
1	0	0										1
9	24	20										52
	4 0 1 0 10 4 1 20 Jan 0 0 0 0 3 5	4 3 0 0 1 1 0 0 10 16 4 2 1 0 20 22  Jan Feb 0 0 0 0 0 1 0 0 0 1 0 0 3 14 5 9 1 0	4       3       3         0       0       0         1       1       1         0       0       2         10       16       12         4       2       6         1       0       0         20       22       24              Jan       Feb       Mar         0       0       4         0       0       0         0       1       0         0       0       0         3       14       13         5       9       3         1       0       0	4 3 3 1 0 0 0 0 1 1 1 1 1 0 0 2 0 10 16 12 10 4 2 6 4 1 0 0 0 20 22 24 16   Jan Feb Mar Apr 0 0 0 0 1 0 0 0 0 1 0 0 0 3 14 13 5 9 3 1 0 0	4 3 3 1 3 0 0 0 0 0 0 1 1 1 1 1 1 2 0 0 0 2 0 0 10 16 12 10 29 4 2 6 4 6 1 0 0 0 0 1 20 22 24 16 41  Jan Feb Mar Apr May 0 0 4 0 0 0 0 1 0 0 0 0 3 14 13 5 9 3 1 0 0	4 3 3 1 3 0 0 0 0 0 0 0 0 1 1 1 1 1 1 2 6 0 0 2 0 0 0 10 16 12 10 29 26 4 2 6 4 6 5 1 0 0 0 1 0 20 22 24 16 41 37   Jan Feb Mar Apr May Jun 0 0 4 0 0 0 0 1 0 0 0 0 3 14 13 5 9 3 1 0 0	4       3       3       1       3       0       2         0       0       0       0       0       0       0         1       1       1       1       2       6       3         0       0       2       0       0       0       0         10       16       12       10       29       26       36         4       2       6       4       6       5       8         1       0       0       0       1       0       0         20       22       24       16       41       37       49     Jan Feb Mar Apr May Jun Jul  O O O  1 O  1 O  0 O  3 14  13  5 9  3 1  1 O O  0 O  1 O  1 O  1 O  1 O  1 O	4 3 3 1 3 0 2 3 0 0 0 0 0 0 0 0 0 0 1 1 1 1 1 1 2 6 3 1 0 0 0 2 0 0 0 0 0 0 10 16 12 10 29 26 36 17 4 2 6 4 6 5 8 5 1 0 0 0 0 1 0 0 2 20 22 24 16 41 37 49 28   Jan Feb Mar Apr May Jun Jul Aug 0 0 4 0 0 0 1 0 0 1 0 0 0 0 3 14 13 5 9 3 1 0 0	4       3       3       1       3       0       2       3       1         0       0       0       0       0       0       0       0       0         1       1       1       1       2       6       3       1       0         0       0       2       0       0       0       0       0       0         10       16       12       10       29       26       36       17       10         4       2       6       4       6       5       8       5       5         1       0       0       0       1       0       0       2       0         20       22       24       16       41       37       49       28       16     Jan Feb Mar Apr May Jun Jul Aug Sep  O O O  1 O O  2 O O  3 14  O O O  3 14  13  5 9 3  1 O O  O O  The property of the pro	4       3       3       1       3       0       2       3       1       0         0        0       0       0       0       0       0       0       0       0       0       0       1       0       0       2       0       1       1       0       0       2       0       1       1       0       0       1       0       0       0       1       0	4       3       3       1       3       0       2       3       1       0       6         0        0       0       0       0       0       0       0       0       0       0       0       0       0       0       0       0       0       0       1       1       0       0       2       0       1       1       1       1       0       0       2       0       1       1       1       1       0       0       0       0       0       0       0       0       0       0       0       0       0       0       0       0       0	4 3 3 1 3 0 2 3 1 0 6 2 0 0 0 0 0 0 0 0 0 0 0 0 0 0 0 0 1 1 1 1

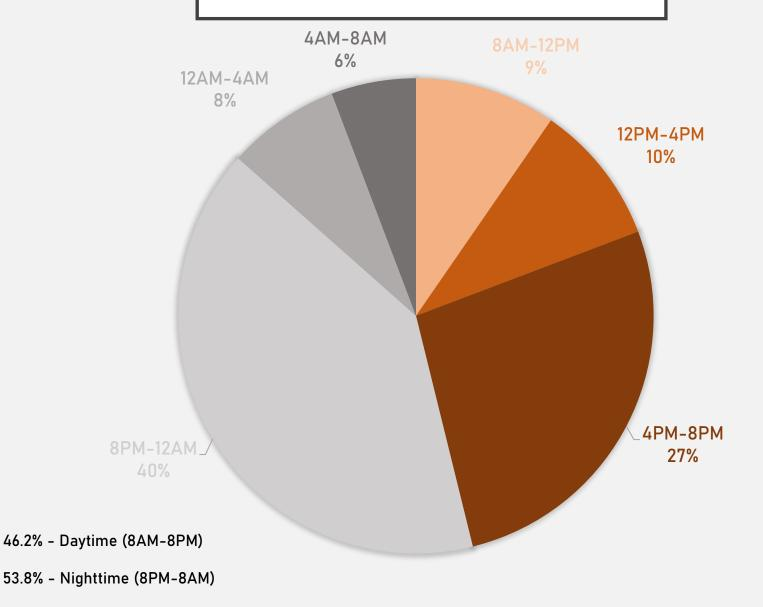
### FOREST PARK SOUTHEAST 2024 VS 2025



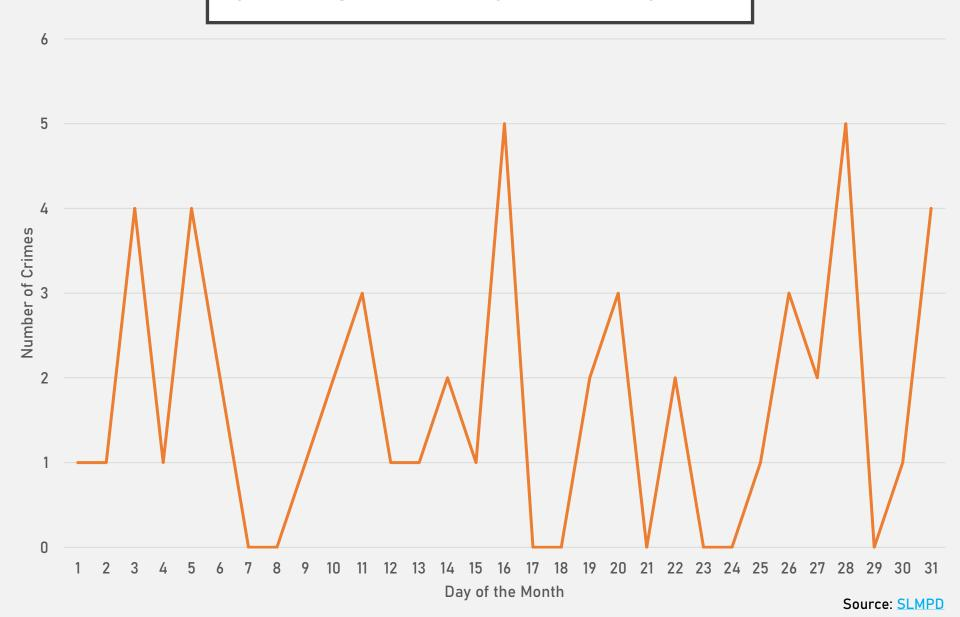
### FOREST PARK SOUTHEAST CRIMES BY DAY OF THE WEEK



### FOREST PARK SOUTHEAST CRIMES BY TIME OF DAY



### FOREST PARK SOUTHEAST CRIMES BY DAY OF THE MONTH



#### CENTRAL WEST END NEIGHBORHOOD DETAIL

### CENTRAL WEST END SUMMARY NOTES

#### 124 total crimes in March 2025

- Down 3% compared to March 2024 (128 crimes)
- 20 crimes against persons in March 2025
  - Down 17% compared to March 2024 (24 crimes)
- 397 total crimes so far in 2025
  - Down 18% compared to this time in 2024 (483 crimes)
  - 60 crimes against persons so far in 2025
    - Down 5% compared to this time in 2024 (63 crimes)

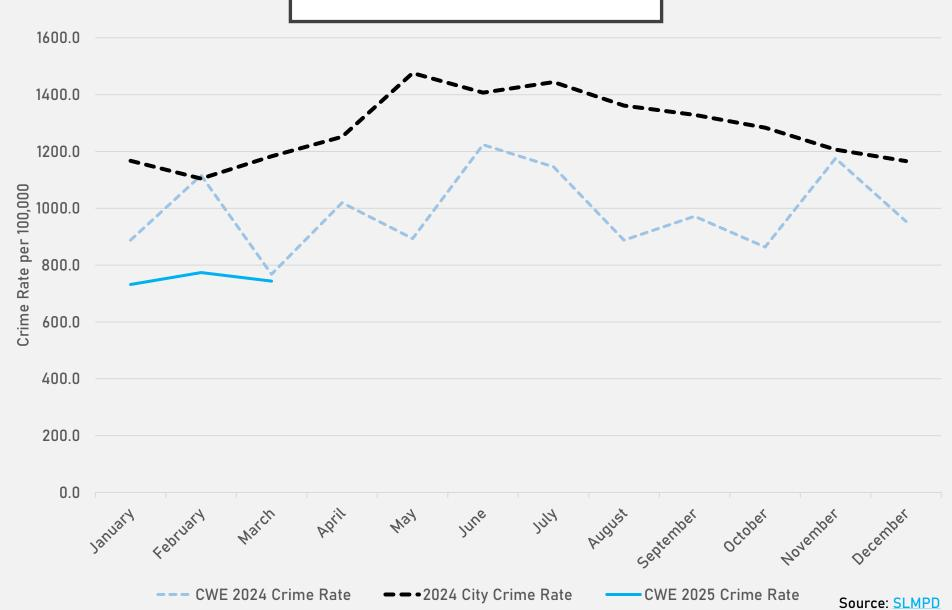
Source: <u>SLMPD</u>

#### CENTRAL WEST END YEAR TO YEAR COMPARISON

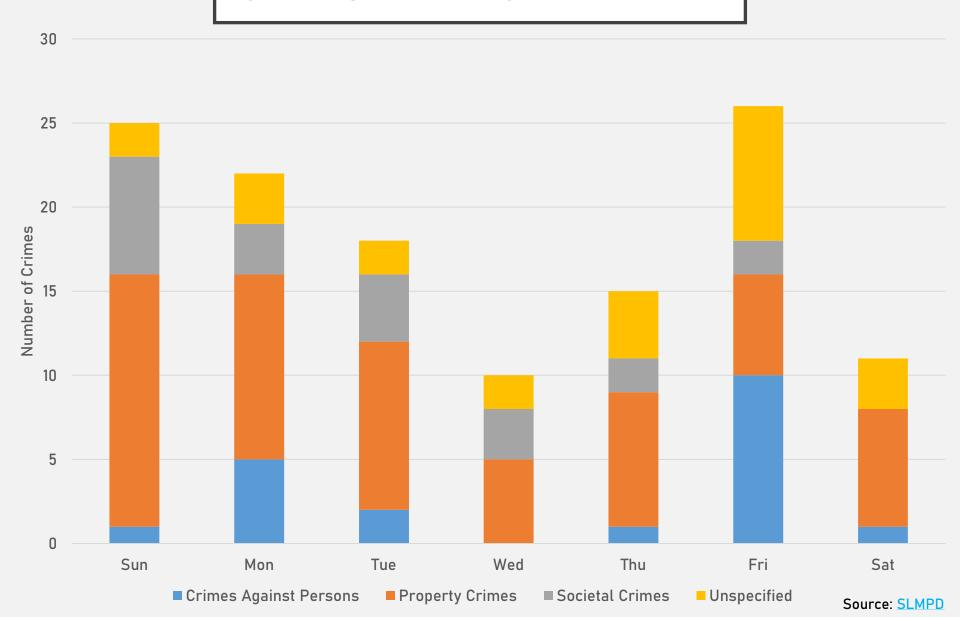
2	0	2	4
2	U	2	4

Crimes	Jan	Feb	Mar	Apr	May	Jun	Jul	Aug	Sep	Oct	Nov	Dec	Total
Aggravated Assault	0	7	0	5	6	8	0	4	2	10	6	3	51
Arson	1	0	0	0	0	0	0	0	0	0	0	0	1
Burglary	9	10	9	8	6	10	6	5	5	6	6	1	81
Homicide	0	1	0	0	0	0	0	0	0	0	0	0	1
Larceny	52	37	35	53	47	63	68	37	62	39	85	59	637
Motor Vehicle Theft	16	27	9	26	16	22	17	16	17	11	6	22	205
Robbery	2	5	0	2	3	4	0	2	3	2	1	1	25
Total	80	87	53	94	78	107	91	64	89	68	104	86	1001
2025													
Crimes	Jan	Feb	Mar	Apr	May	Jun	Jul	Aug	Sep	Oct	Nov	Dec	Total
Aggravated Assault	7	5	9										2
Arson	0	0	0										C
													·
Burglary	5	7	6										18
Burglary Homicide	5 0	7 0	6										
													18
Homicide	0	0	0										18
Homicide Larceny	0 40	0 35	0 34										18 0 109

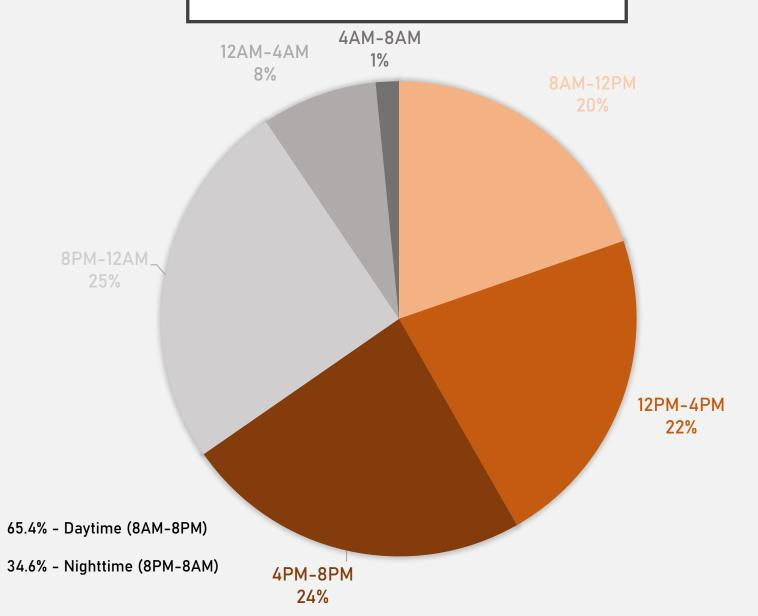
### CENTRAL WEST END 2024 VS 2025



### CENTRAL WEST END CRIMES BY DAY OF THE WEEK



### CENTRAL WEST END CRIMES BY TIME OF DAY



### CENTRAL WEST END CRIMES BY DAY OF THE MONTH

